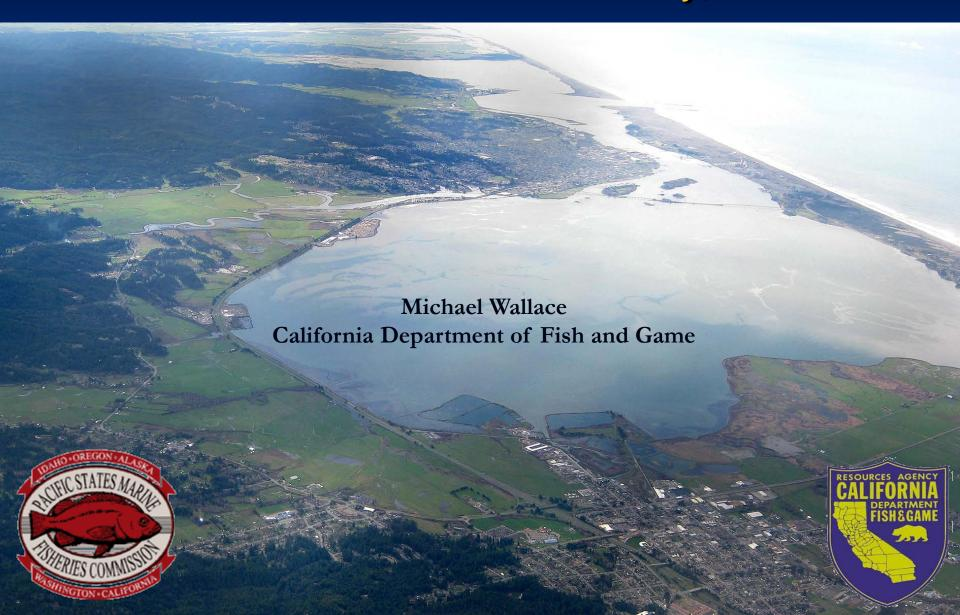
# Response of Juvenile Salmonids to Habitat Restoration in Humboldt Bay, CA





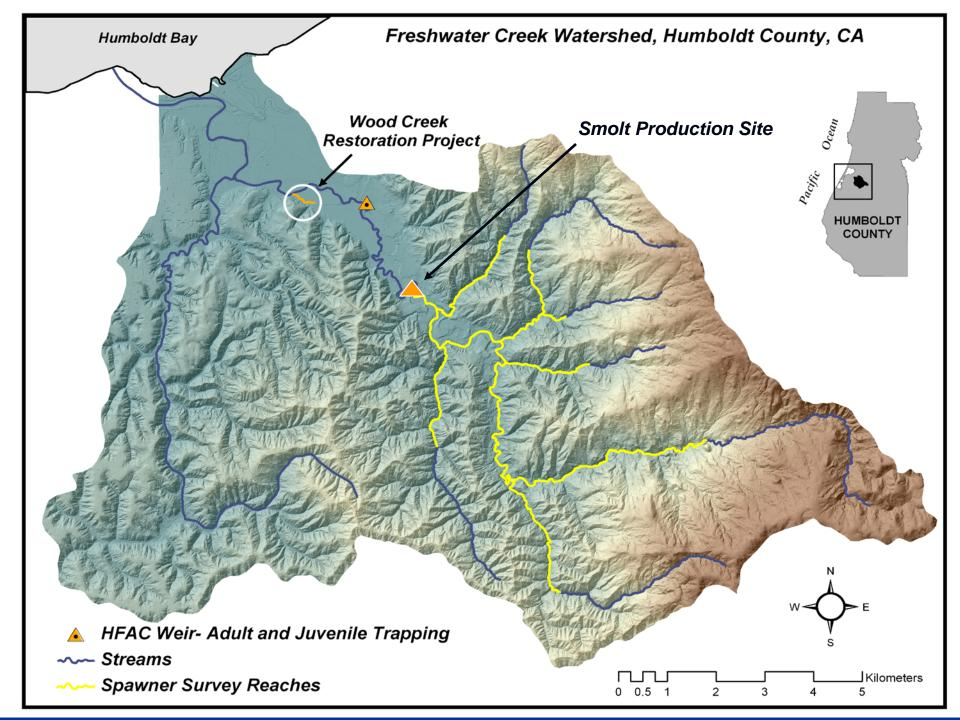


# What did the fish tell us about habitat needs and use?

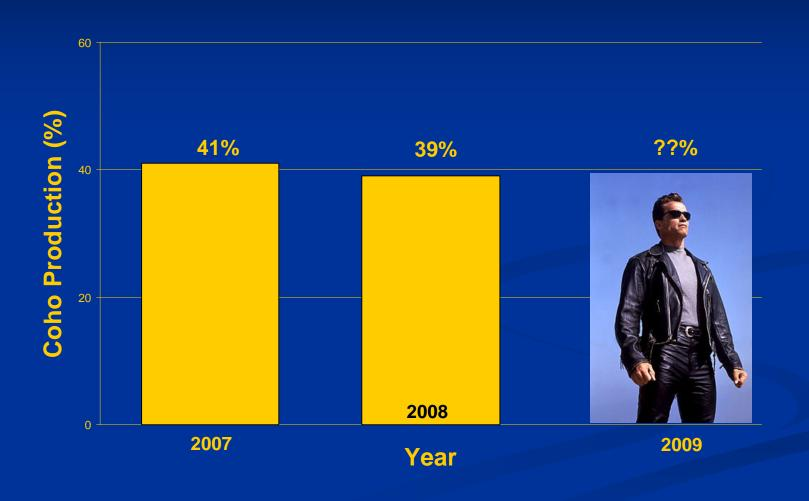
#### **Coho Salmon Catches 2007-2009**

		Rocky	Wood	Mart:	in
Dates		Gulch	Cree	k Sloug	gh Total
Jan-Mar	07	48	86	4	138
Apr-Jun	07	29	29	71	129
Jul-Sep	07	0	17	17	34
Oct-Dec	07	1	17	22	40
Jan-Mar	08	20	125	123	268
Apr-Jun	08	16	50	76	142
Jul-Sep	08	0	1	7	8
Oct-Dec	08	0	5	17	22
Jan-Mar	09	28	46	435	509
Apr-Jun	09	3	22	247	272

Three life history types for coho salmon



# Portion of Coho Smolts Originating From Stream-Estuary Ecotone



#### Conclusions

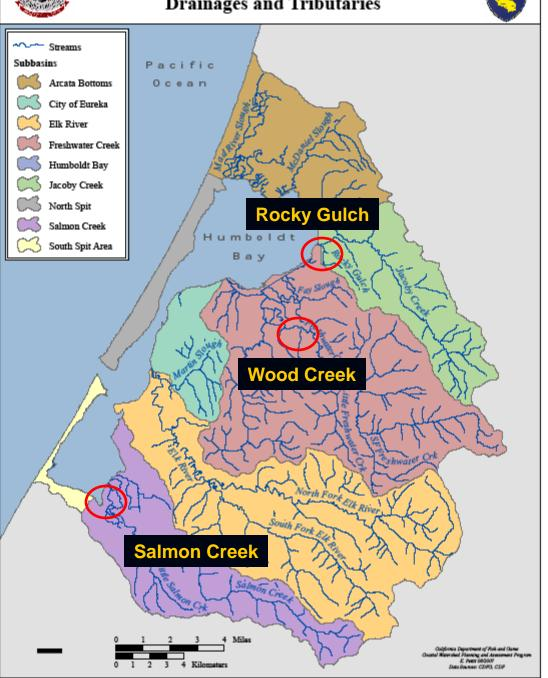
- Appears at least three juvenile coho life history patterns in FW and Elk R Sloughs
- Juvenile coho rear in non natal freshwater stream-estuary ecotone for months
- Ricker 2011-Once 'stream' habitat carrying capacity reached, lower basin/estuary populated by YOY emigrants
- Ricker 2011- Lower basin/estuary providing majority of smolt production when populated by YOY emigrants
- Salmonids grow faster in freshwater-estuary ecotone than stream habitat
- Coho residing in estuary/FW ecotone may have higher marine survival





#### Humboldt Bay Watershed Drainages and Tributaries







# **PIT Tag Antennas**





Solar panels and data storage

Antennas at pond opening



# **Rocky Gulch Restoration** & Monitoring

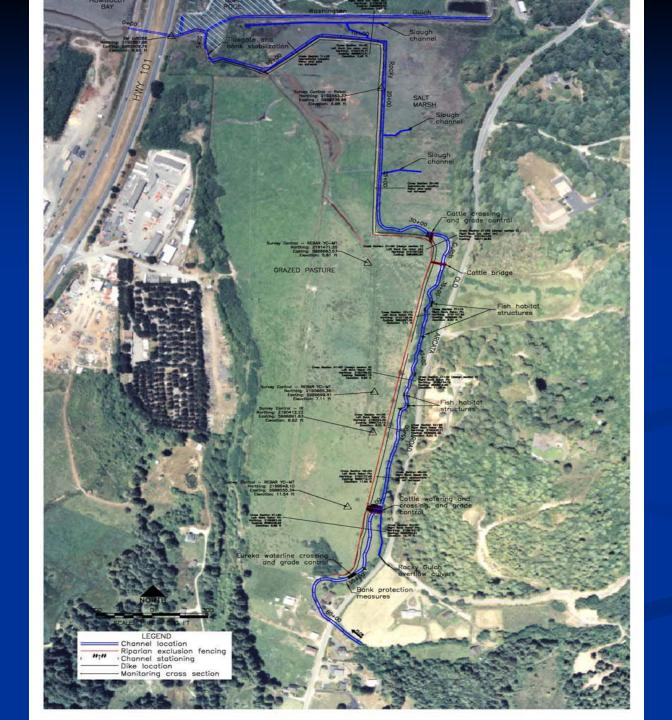
Landowner: Rodoni Family

Project Planning: McBain and Trush

Design Engineer: Jeff Anderson & Assoc.

Fish Monitoring: CA Dept Fish & Game

Funding: SFRA; CDFG; FRGP; NOAA; USFWS









#### **Coho Salmon Catches 2007-2009**

		Rocky	Wood	Mart:	in
Dates		Gulch	Cree	k Sloug	gh Total
Jan-Mar	07	48	86	4	138
Apr-Jun	07	29	29	71	129
Jul-Sep	07	0	17	17	34
Oct-Dec	07	1	17	22	40
Jan-Mar	08	20	125	123	268
Apr-Jun	08	16	50	76	142
Jul-Sep	08	0	1	7	8
Oct-Dec	08	0	5	17	22
Jan-Mar	09	28	46	435	509
Apr-Jun	09	3	22	247	272

Three life history types for coho salmon

# **Wood Creek Restoration** & Monitoring

Landowner: North Coast Regional Land Trust

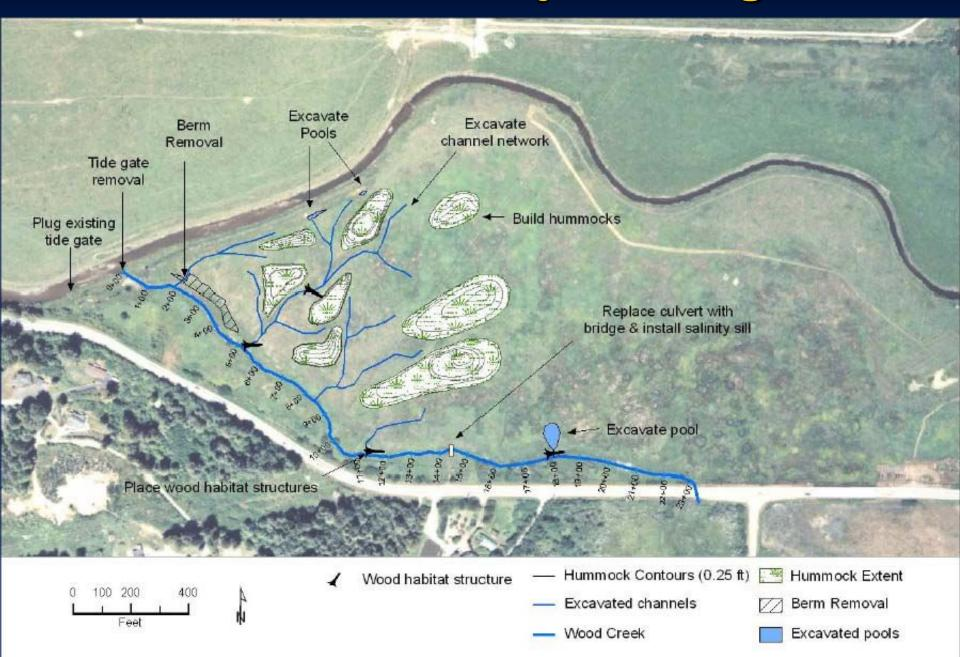
Project Planning: Redwood Community Action Agency

Design Engineer: Jeff Anderson & Assoc.

Fish Monitoring: CA Dept Fish & Game

Funding: SFRA; CDFG; FRGP; NOAA; USFWS

# **Wood Creek Project Design**












# **New Off-Channel Pond**





#### **Coho Salmon Catches 2007-2010**

	Rocky	Wood	Martin	
Dates	Gulch	Creek	Slough	Total
Jan-Mar 07	48	86	4	138
Apr-Jun 07	29	29	71	129
Jul-Sep 07	0	17	17	34
Oct-Dec 07	1	17	22	40
Jan-Mar 08	20	125	123	268
Apr-Jun 08	16	50	76	142
Jul-Sep 08	0	1	7	8
Oct-Dec 08	0	5	17	22
Jan-Mar 09	28	46	435	509
Apr-Jun 09	3	22	247	272
Jul-Sep 09		4		
Oct-Dec 09		4		
Jan-Mar 10		140		
Apr-Jun 10		22		
Jul-Sep 10		2		
Oct-Dec 10		5		
Jan-Mar 11		20		
Apr-Jun 11		37		
Jul-Sep 11		48		
Oct-Dec 11		33		
Jan-Mar 12		268		
Apr-Jun 12		107		

# Comparison of Annual Coho Use of Wood Creek Pond 2010-2012

	Total	Number of	Total Number
	Number Coho	Freshwater Creek	Coho Detected
<u>Year</u>	Detected	Coho Detected	Jan-Mar .
2010*	153	46	140
2011	45	28	20
2012	305	70	249

<sup>\*</sup> Antenna installed 1/29/10

Wood Creek March 2, 2012 Water Quality Site	Depth (feet)	Water Temperature (° C)	Salinity (ppt)	Dissolved Oxygen (mg/l)
Time 0940 hrs				
surface	0.5	6.9	0.2	6.30
middle	2.0	10.0	4.4	5.79
bottom	4.0	13.4	6.8	0.78
Wood Creek August 7, 2012 Water Quality Site	Depth (feet)	Water Temperature (° C)	Salinity (ppt)	Dissolved Oxygen (mg/l)
Time 1715 hrs				
surface	0.5	17.4	4.4	7.05
middle	2.0	24.4	13.1	12.53
bottom	4.0	23.0	14.2	15.91

## **Monitoring Results**

- Brackish water more prevalent after flap gate removed and crossing replaced
- New pond and culvert pool remain fresh water through winter and spring
- Pond supported large numbers of coho throughout Winter and Spring 2010,fewer in 2011, and large numbers again in 2012
- Preconstruction coho found distributed throughout main channel; Post construction majority found in pond and culvert pool

# **Monitoring Results (cont.)**

- Mean residence time in pond was:
  - 23 days (range 1-87 days) in 2009/10
  - 26 days (range 1-67 days) in 2010/11
  - 11 days (range 1-96 days) in 2011/12
- In 2009/10 only 7% of coho captured in pond contained PIT tags, so the 153 coho were only a small portion of coho rearing in pond
- The pond antenna detected coho from throughout the Freshwater Cr basin tagged by CDFG the previous fall; 46 in 2010, 28 in 2011, and 70 in 2012.



# Salmon Creek Estuary Restoration & Monitoring

Landowner: U.S. Fish and Wildlife

Project Planning: Mitch Ferro-PCFWWRA

Design Engineer: Mike Love and Assoc.

Fish Monitoring: CA Dept Fish & Game

Funding: SFRA; CDFG; FRGP; NOAA; USFWS others











# The Number of Juvenile Coho Salmon Steelhead Trout and Tidewater Goby Captured<sup>a</sup> in Off Channel Ponds and Old Salmon Creek Stream Channel 2011-2012

	P	ond	1	Po	ond	2	Por	nd :	3	Por	nd 4	4	old C	hanı	nel
Date	CO	SH	TG	CO	SH	TG	CO	SH	TG	CO	SH	TG	CO	SH	TG .
11/11	0	0	0	0	0	0	0	0	0	0	0	0	0	0	0
12/11	0	1	3	0	0	20	0	0	3	0	0	0	0	2	0
01/12	1	3	20	1	2	26	0	0	0	0	0	0	0	0	0
02/12	9	1	1	0	0	80	0	0	0	0	0	0	0	0	0
03/12	49	6	1	5	1	37	1	0	0	0	0	0	0	0	0
04/12	0	1	0	0	0	33	0	0	0	0	0	0	0	0	0
05/12	31	0	1	7	1	12	0	0	0	0	0	0	0	0	0
06/12	0	0	0	2	0	1	0	0	0	0	0	0	0	0	0
7-9/12	0	0	462	0	0	168	0	0	0	0	0	0	0	0	0
Total	90	12	488	15	4	377	1	0	3	0	0	0	0	2	0

<sup>&</sup>lt;sup>a</sup> Fish captured with seine nets and minnow traps
One longfin smelt captured in Pond 1 in January 2012

Salmon Creek March 21, 2012 Water Quality Site	Depth (feet)	Water Temperature (° C)	Salinity (ppt)	Dissolved Oxygen (mg/l)
Pond 1 (time 1020 hrs)  West Transect surface middle bottom	0.5 2.3 4.5	10.1 10.0 10.0	0.1 0.1 0.1	9.92 9.25 9.74
Pond 2 (time 1145 hrs)  West Transect surface middle bottom	0.5 2.0 4.0	10.7 10.5 10.4	0.1 0.1 0.1	7.98 9.23 8.42
Pond 4 (time 1030 hrs) Inside Transect surface middle bottom	0.5 2.0 4.0	10.3 10.2 10.3	0.1 0.1 0.1	9.13 9.46 8.83
Salmon Creek July 26, 2012 Water Quality Site	Depth (feet)	Water Temperature (° C)	Salinity (ppt)	Dissolved Oxygen (mg/l)
		Temperature	_	Oxygen
Water Quality Site  Pond 1 (time 1115 hrs)  West Transect surface middle	0.5 1.5	Temperature (° C) 18.5 19.1	(ppt) 19.2 25.4	Oxygen (mg/l) 6.15 5.98


## **Monitoring Results**

- From January to June 2012 CDFG captured 106 juvenile coho salmon in the newly built off channel ponds
- This is more coho than CDFG captured in Salmon Creek from 2005-2011 combined
- From December 2011 to June 2012
   CDFG's PIT tag antenna at the opening of the most upstream pond detected 78 coho salmon and 16 steelhead trout

## **Monitoring Results (con't)**

- The most upstream pond remained primarily fresh throughout the winter and spring while the other ponds became more brackish as you moved downstream
- Coho mean residence time in pond was 15 days (range 1-83 days). Detections from Jan to June 2012. SH mean residence time 36 days (1-130 days).
- Tidewater Goby colonized the new ponds during the winter and spring





#### Recommendations

- Determine target species and life stage
- Create freshwater habitat ??
- Consider your source of fish
- Increase connectivity between watersheds; think laterally instead of linearly
- Off channel habitat not limited to streamestuary ecotone; creating off channel low gradient habitat should be sited in any appropriate location in the basin

### Recommendations (con't)

- How does creating off channel habitat fit in with watershed function?
- Off channel habitat does not need to support salmonids year-round to be a success
- Off channel habitat in stream-estuary ecotone does not need to be used by salmonids every year to be a success
- Plan for periodic maintenance to keep ponds from filling with sediment

